

Sinking of Amphibious Passenger Vessel Stretch Duck 7 Table Rock Lake, near Branson, Missouri July 19, 2018

Managing Director's Introduction

- Brian Young Investigator-in-Charge
- Marcel Muise Operations and Response
- Michael Karr Survival Factors
- Michael Richards Meteorology
- Nicole Ashby Writer / Editor



Managing Director's Introduction

- Morgan Turrell Acting Director, Office of Marine Safety
- Liam LaRue Chief of Investigations, Office of Marine Safety
- Rob Jones Deputy Chief of Investigations, Office of Marine Safety
- Eric Stolzenberg Chief of Product Development, Office of Marine Safety
- Kathleen Silbaugh General Counsel
- Kathryn Catania Deputy Director, Office of Safety Recommendations and Communications
- Jim Ritter Director, Office of Research and Engineering
- Sean Payne Recorder Specialist, Office of Research and Engineering
- Jeff Marcus Chief, Safety Recommendations Division, Office of Safety Recommendations and Communications
- Mary Pat McKay Chief Medical Officer, Office of Research and Engineering






Accident Overview Brian Young, IIC

On-Scene Team

- Board Member Earl F. Weener
- Office of Marine Safety
- Office of Aviation Safety
- Office of General Counsel
- Office of Research and Engineering
- Office of Safety Recommendations and Communication





Investigation Team

- Brian Young, Investigator-in-Charge, MS-10
- Marcel Muise, Operations and Response, MS-10
- Michael Karr, Survival Factors, MS-10
- Michael Richards, Meteorology, AS-30
- Dr. Mary Pat McKay, Medical, RE-1
- Nicole Ashby, Report Writer / Editor, MS-20



Staff Who Supported Investigation Team

- Candi Bing, MD-3
- Katrina Givens, CIO-40
- Dan Horak, RE-60
- Kristyn Jeschelnik, MS-20
- Jeff Marcus, SRC-50
- Sean Payne, RE-40
- Christy Spangler, SRC-60
- Shaun Williams, AS-CEN



Staff Who Produced Virtual Board Meeting

- James Anderson, SRC-60
- Michael Anthony, CIO-1
- Deidra Esters, AD-10
- Keith Holloway, SRC-10
- Carl Perkins, AD-10
- Kelley Romeo, CIO-60
- Van Slovak, CIO-10
- Rahiq Syed, CIO-60
- John Whitener, CIO-10



Parties to the Investigation

- US Coast Guard
- Ripley Entertainment Inc. dba Ride The Ducks
- Missouri State Highway Patrol
- National Weather Service
- Federal Aviation Administration




Stretch Duck 7





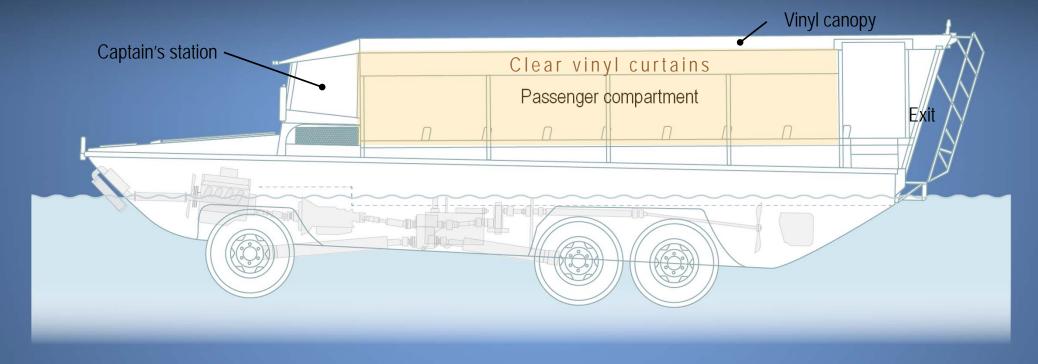
Stretch Duck 7







Stretch Duck 7





Ride The Ducks Branson



Vrxuth#Jrrjoh#Iduw



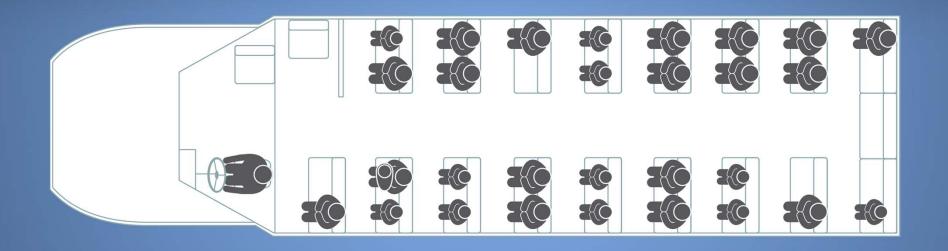


Accident Events

- 1120 Severe thunderstorm watch issued
- 1828 Passengers board duck dock
- 1830 Manager-on-duty advises captain to go to water first
- 1832 Severe thunderstorm warning issued
- 1833 Stretch Duck 7 departs duck dock



Departing Duck Dock



31 Persons on board — 1 Captain, 1 Driver, and 29 Passengers



Entering the Water





Touring the Lake





Encountering Severe Weather



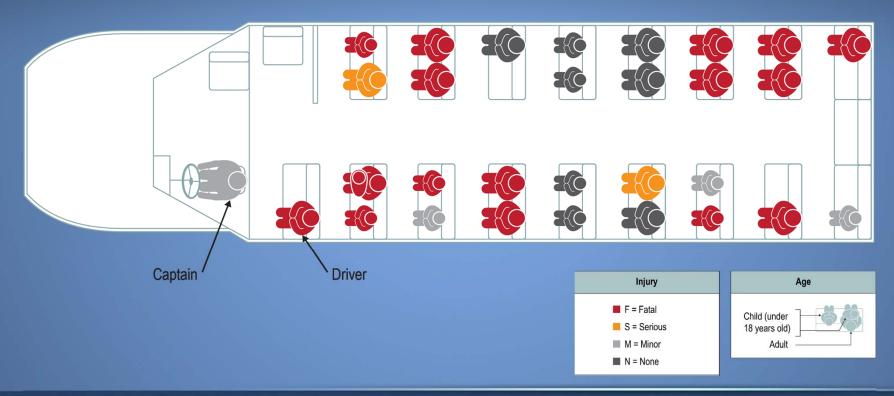


Attempting to Exit the Lake





Sinking of Stretch Duck 7






Salvage of Stretch Duck 7





Related Accident: Miss Majestic, 1999





Safety Issues

- Company oversight
- Engine compartment ventilation closures
- Reserve buoyancy
- Survivability
- Coast Guard oversight



Exclusions

- Propulsion
- Steering
- Bilge systems
- Alcohol
- Impairing drugs



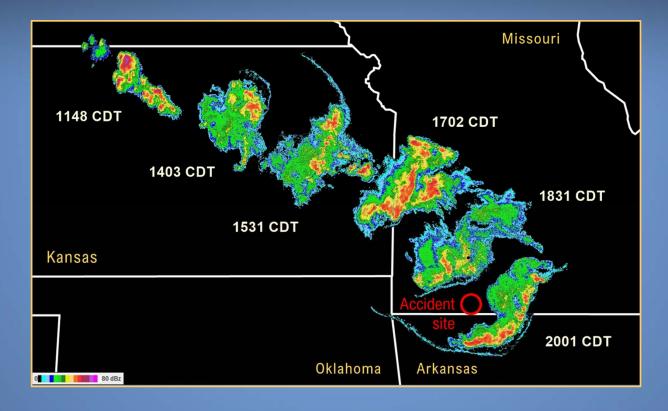


National Transportation Safety Board



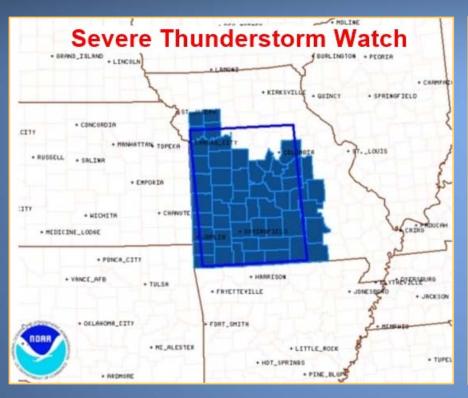
Meteorological Information Michael Richards, Meteorology Group Chairman

Progression of Severe Thunderstorm





Accurate Forecasts / Timely Notifications



BULLETIN - IMMEDIATE BROADCAST REQUESTED Severe Thunderstorm Warning National Weather Service Springfield MO 632 PM CDT THU JUL 19 2018

The National Weather Service in Springfield has issued a

- * Severe Thunderstorm Warning for...
- Taney County in southwestern Missouri... Stone County in southwestern Missouri...
- Barry County in southwestern Missouri...
- * Until 730 PM CDT.
- * At 631 PM CDT, severe thunderstorms were located along a line extending from near Sparta to near Wheaton, moving southeast at 50 mph.

HAZARD...60 mph wind gusts. SOURCE... Radar indicated.

IMPACT... Expect damage to roofs, siding, and trees.

Locations impacted include ...

Branson...

Table Rock Lake ..


Roaring River State Park...

Lake Tanevcomo ... Bull Shoals Lake...

Table Rock State Park ...




Leading Edge of Storm



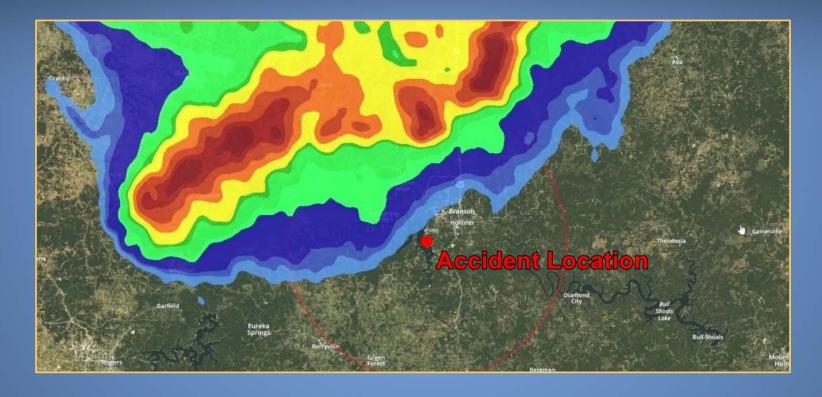


Maximum Wind Gust





Ride The Ducks' Radar Image







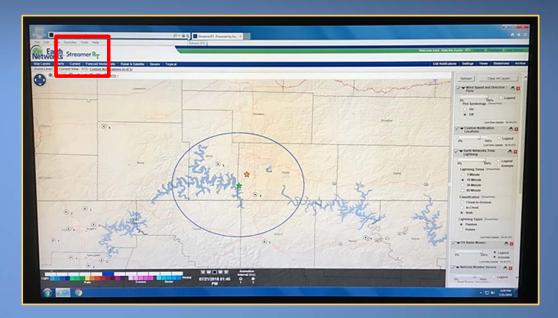
National Transportation Safety Board



Operations Marcel Muise, Operations Group Chairman

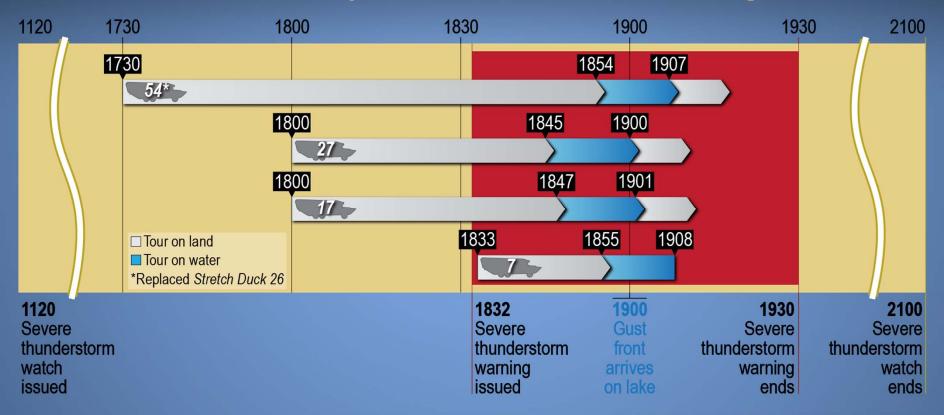
Company Weather Monitoring

- StreamerRT
 - Radar display
 - Email alerts
 - Severe thunderstorm warning at 1832
 - Lightning observed within 20 miles at 1849





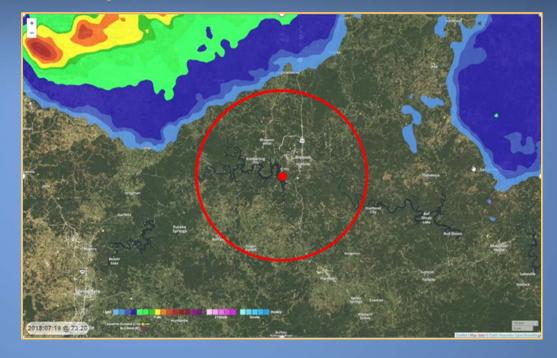
Company Weather Monitoring






Water-Entry Restrictions





Company's Actions

- On-the-water operating limits
 - 2012 Operations Manual
 - Certificate of inspection
 - Stability letter
- Risk-assessment/ decision-making tools
- Go/no-go specifications





Captain's Actions

- Dispatched to lake by manager-on-duty
- Calm water and blue sky
- Other duck boats on lake
- Not aware of severe thunderstorm warning





Captain's Actions

- Followed Operations
 Manual instructions
- Headed for exit ramp
- Putting bow into seas
 - Minimized wind heel
 - Protected low freeboard





Weather-Training Requirements

BULLETIN - IMMEDIATE BROADCAST REQUESTED Severe Thunderstorm Warning National Weather Service Springfield MO 632 PM CDT THU JUL 19 2018

The National Weather Service in Springfield has issued a

* Severe Thunderstorm Warning for...
Taney County in southwestern Missouri...

Stone County in southwestern Missouri...
Barry County in southwestern Missouri...

* Until 730 PM CDT.

* At 631 PM CDT, severe thunderstorms were located along a line extending from near Sparta to near Wheaton, moving southeast at 50 mph.

HAZARD...60 mph wind gusts.

SOURCE...Radar indicated.

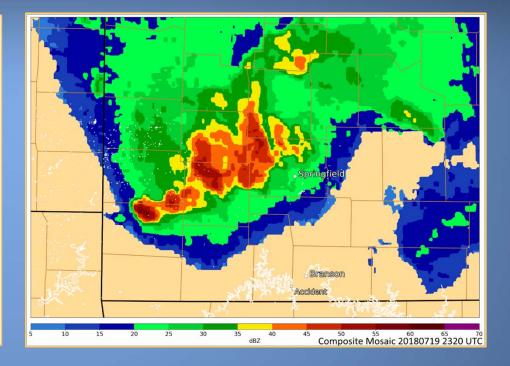
IMPACT... Expect damage to roofs, siding, and trees.

* Locations impacted include...
Branson...

Table Rock Lake...

Roaring River State Park...

Lake Taneycomo...
Bull Shoals Lake...
Table Rock State Park...







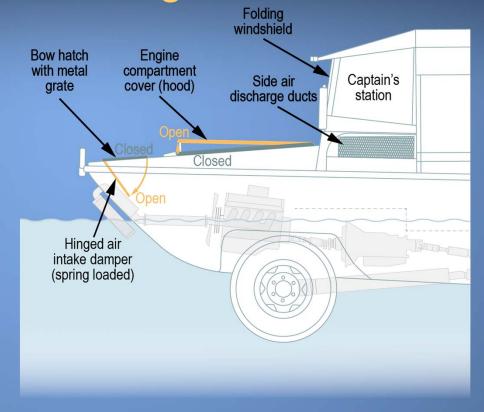
National Transportation Safety Board



Engineering Factors Brian Young, IIC / Engineering Group Chairman

Initial Water Ingress









Vrxufh#Mqqh#Fdu





Vrxufh=#haah#Fdu






Vrxufh#hqqh#du



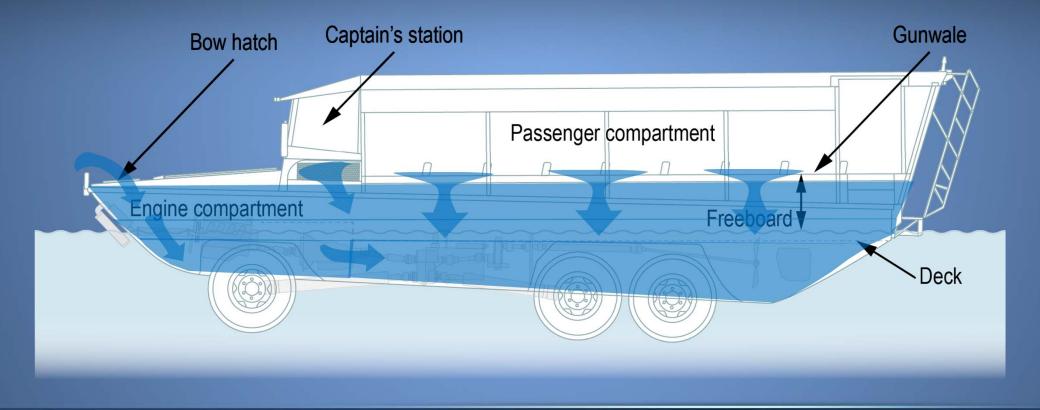


Vrxufh=Mhqqh#Fdu:



Vrxufh=Mhqqh#Fdu

Lack of Subdivision






Lack of Subdivision







Design Differences







Design Differences







National Transportation Safety Board



Survival Factors Michael Karr, Survival Factors Group Chairman

Side Curtains





Side Curtains

- Obstruct "over the side" escape route
- Could be released during an emergency
- Unless released, over-the-side escape not possible





Side Curtains

- Portside curtain released
- Starboard-side curtain not released Escape blocked for passengers on starboard side





Lifejackets



Lifejackets


 Once submerged inside an enclosed space, added buoyancy impedes mobility and escape





Canopy

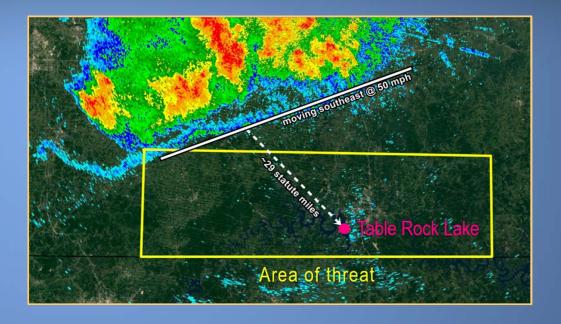
- NTSB removal for waterborne operations
- Coast Guard no action taken
- NVIC deficient guidance and/or application





NVIC 1-01

- Requires guidance for operations
- Needs to address weather abort points





NVIC 1-01

- "Realistic" guidance for vessels lacking reserve buoyancy that sink quickly
- Prevent trapped passengers








National Transportation Safety Board



Emergency Response Marcel Muise, Response Group Chairman

Showboat Branson Belle





Showboat Branson Belle

- All survivors pulled from water at paddle wheel, tug, and stiff arm
- Other victims drifted out into lake
- All survivors rescued before first responders arrived





Emergency Response

- First 911 call at 1908
- Firefighters on scene at 1925
- Provided triage and transport for survivors





National Transportation Safety Board